# Welcome to the West Area Planning Committee

- This planning committee meeting is held in public but it is not a public meeting.
- Members of the public can speak to the committee for or against applications on the
  agonda for up to five minutes
- $\omega$  agenda for up to five minutes.
- If you wish to speak, you must register before the meeting starts. You can ask the clerk to add your name to the speakers' list if you did not register beforehand.
- Information on meeting protocol and conduct at the committee is set out in the Code of Practice in the agenda. Copies are available.





#### View of main site at Percy Street junction



#### **View of rear of main site from Charles Street**

300 H HH



ישכשכי

#### **View into site from Charles Street**






### View from Iffley Road looking down Percy Street



### View from Percy Street looking towards Iffley Road





## **View from Harold Hicks Place**





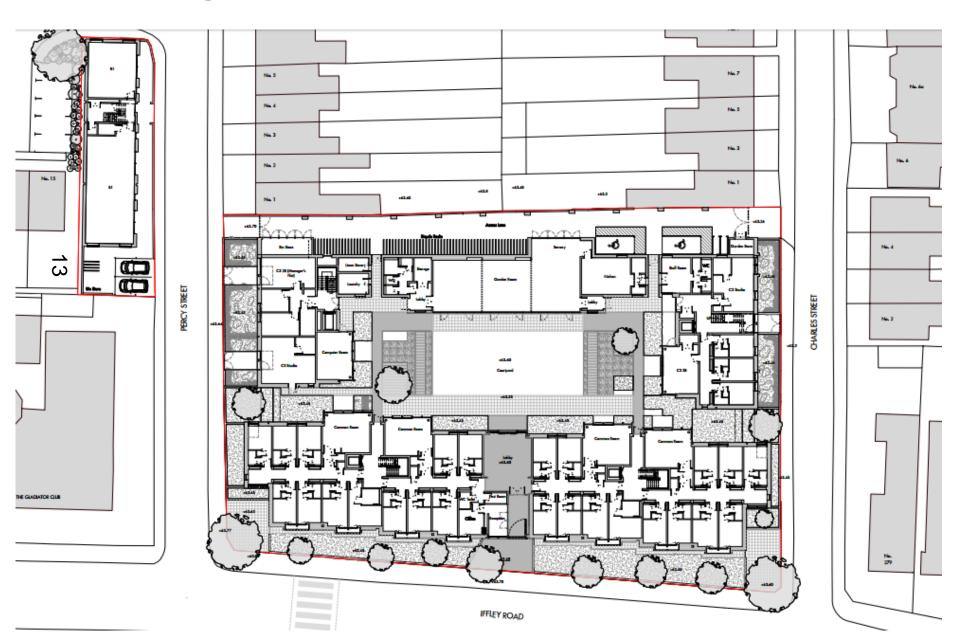




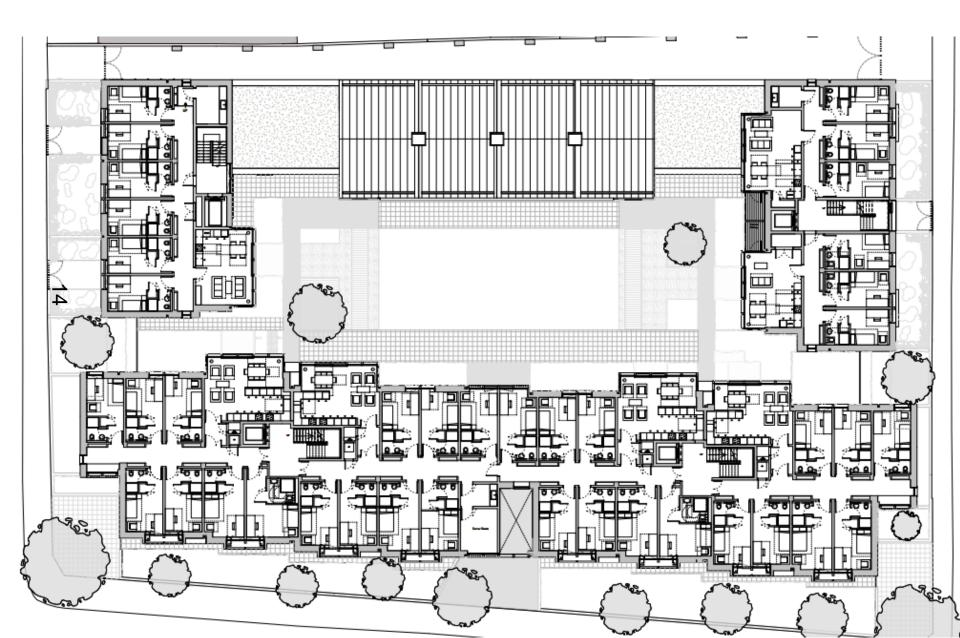
www.oxford.gov.uk



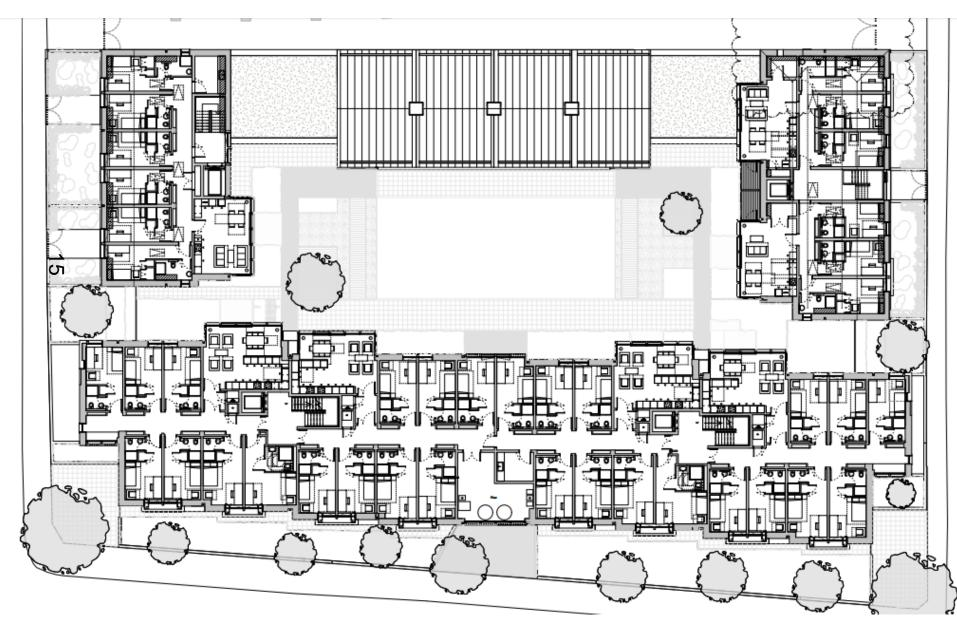
#### Site-wide ground floor plan – proposed



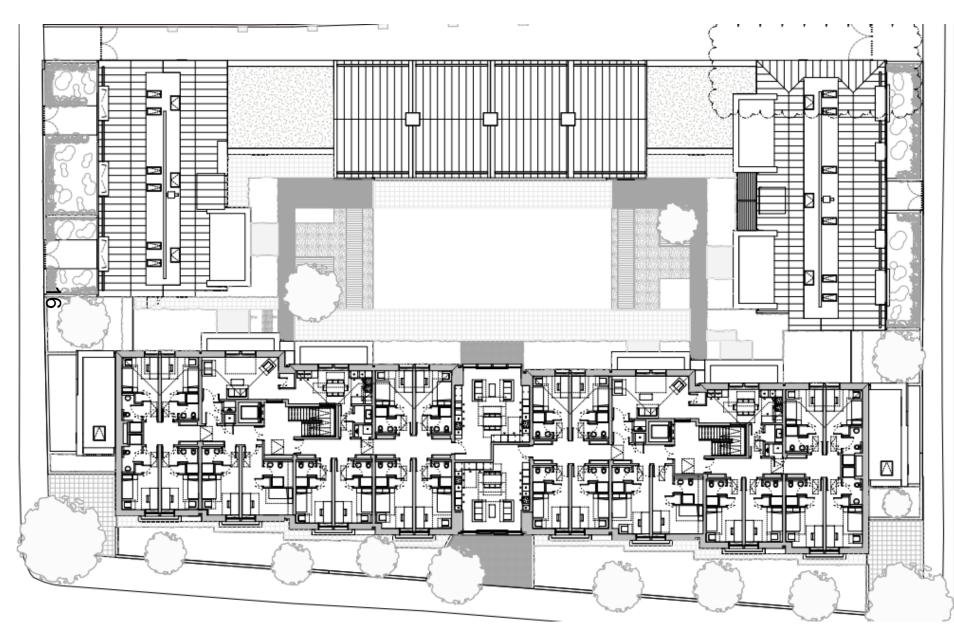
#### Main site – proposed first floor



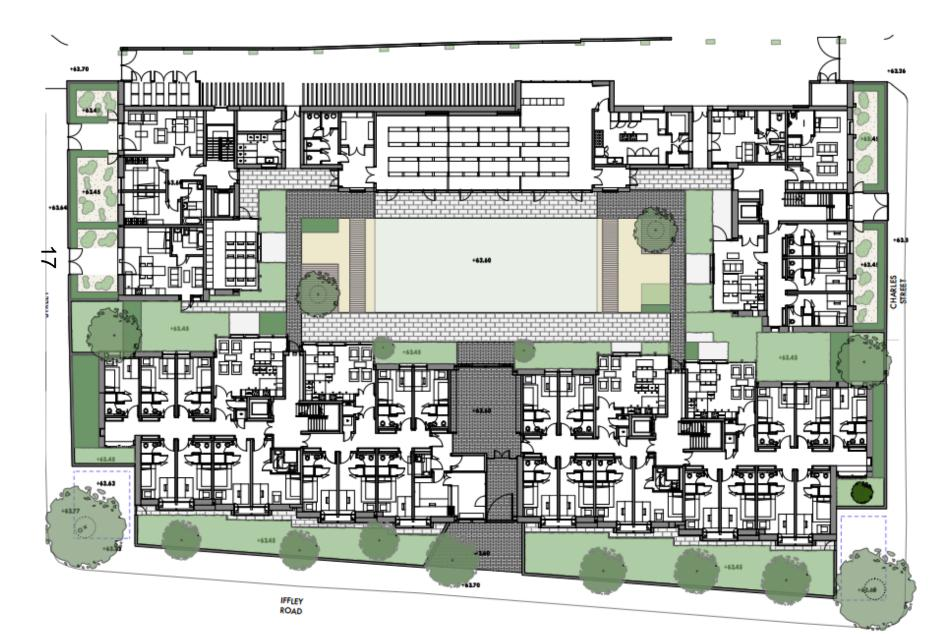
### Main site – proposed second floor



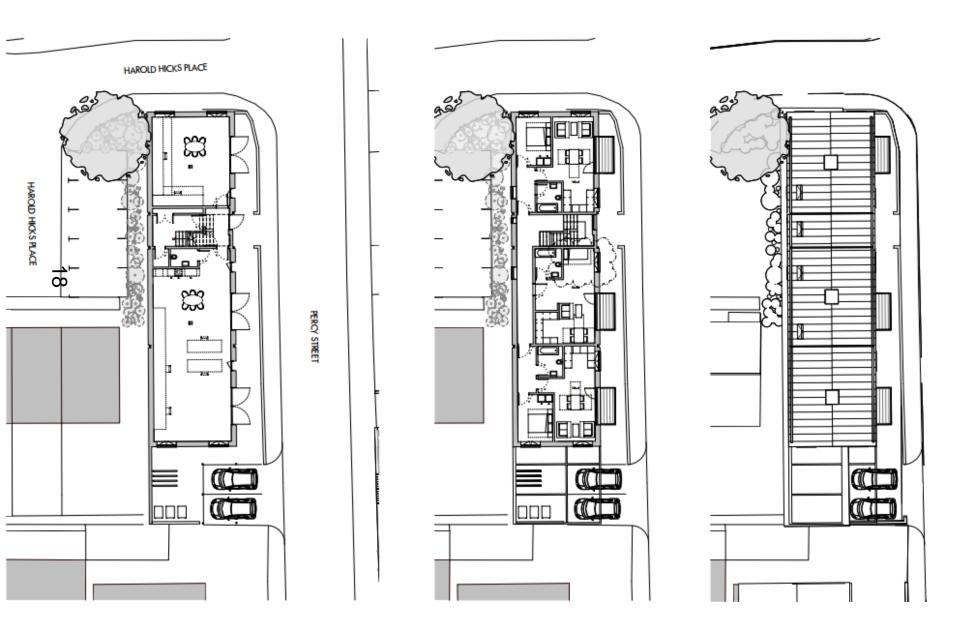
## Main site – proposed third floor



#### Main site – landscape plan



#### **Garage site – proposed floor plans**



### **Iffley Road elevation**





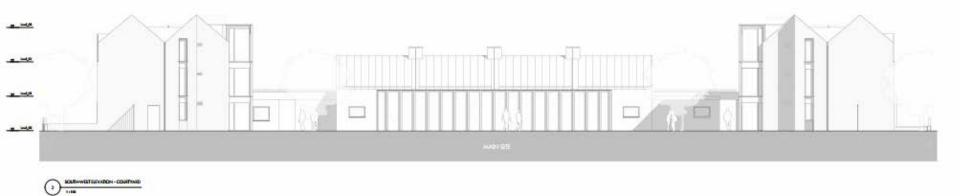


### **Rear elevations – proposed**

#### **Rear Iffley Road elevation**



#### Internal courtyard elevation



### **Elevations – proposed**

#### **Percy Street elevation**



#### **Charles Street elevation**



### **Garage site elevations – proposed**

ty indigit



# Visualisation – Iffley Road



# Visualisation – Percy Street